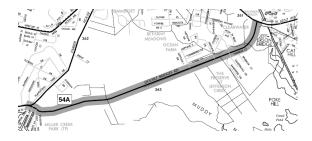


## PROJECTS COMPLETED (2022 – PRESENT)

Georgetown-Lewes Trail – Cool Spring Road to Fisher Road (**September 2022**) Georgetown-Lewes Trail – Mile Marker Sign Installation Phase 2 (**August 2023**) Munchy Branch Road Multi-Use Trail – Phase 1 (**November 2022**) Delaware Avenue (**November 2022**) Capital City Trail Phase III, South State Street to US13 (**September 2023**)

## PROJECTS IN DESIGN/PLANNING

Contract No. T201769009; Double Bridges Road Multi-Use Trail – Phase 1



#### **Project Description**

Design and construction of a 10' wide multi-use trail facility along Double Bridges Road from Muddy Neck Road to Parker House Road.

## **Project Notes**

Addressing preliminary comments.

## **Project Schedule (Subject to change)**

- Semi-final Plan is scheduled for February 2024
- Final ROW Plan is scheduled for July 2024
- Final Construction Plan is scheduled July 2024
- PS&E Submittal is scheduled October 2024

## **DelDOT Project Portal Website**

Double Bridges Road Multi-Use Trail Phase I Project Website - DelDOT

## Contract No. T202101501; Augustine Cut Off Bicycle Improvements



## **Project Description**

Pathway or other bicycle/ pedestrian improvements along Augustine Cut Off from W Park Drive to Lovering Avenue.

### **Project Notes**

Feasibility study was conducted by the City of Wilmington from a Delaware Bicycle Council Grant (2017). A public workshop was not held as part of the feasibility study. DelDOT held a public workshop in March 2022. Next step is to review the feedback and begin development and considering feasibility of concept alternatives. Anticipate construction in Fall 2024

## **Project Schedule (Subject to change)**

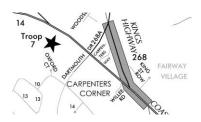
TBD

## **DelDOT Project Portal Website**

Augustine Cut Off Bicycle Network Improvements Project Website - DelDOT

\_\_\_\_\_

Contract No. TBD; Coastal Highway Intersection Improvements



#### **Project Description**

Due to the bicycle accidents at the Kings Highway/SR 1 intersection, this project will be reconfiguring the SR 1 NB right turn lane, which is anticipated to encourage the SR 1 NB right tuning vehicles to reduce their speed to nearly a stop to comfortably make the turn onto Kings Highway. This should enhance the safety and awareness between vehicles turning onto Kings Highway and the high-volume bicyclists crossing the intersection.

#### **Project Notes**

The scope of the SR1/ Kings Highway location is still moving forward but it will no longer be included under T202112901 and are looking for another program to deliver the improvements whether it be as part of a Pave & Rehab contract or another PD South contract.

#### **Project Schedule (Subject to change)**

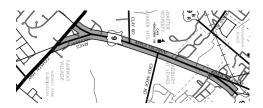
• Final Construction Plan is scheduled for Summer 2024

#### **DelDOT Project Portal Website**

<u>Coastal Highway Intersection Improvements Project Website - DelDOT</u>

\_\_\_\_\_

Contract No. T202212901; US 9, Kings Highway, Dartmouth Drive to Freeman Highway



### **Project Description**

This project consists of widening Kings Highway from Dartmouth Drive to the split with Freeman Highway. The project includes intersection reconstruction, multimodal upgrades (shared use path and sidewalks) throughout the project limits, and integration of the Kings Highway and Gills Neck Road Master Plan.

#### **Project Notes**

Public workshop being planned for February 2024.

## **Project Schedule (Subject to change)**

TBD

## **DelDOT Project Portal Website**

US 9, Kings Highway, Dartmouth Drive to Freeman Highway Project Website - DelDOT

\_\_\_\_\_\_

## Contract No. T202201501; School Lane Pathway



### **Project Description**

The project proposes a 2,150-foot bike trail from Frenchtown Road to School Lane within the city limits of New Castle. The path will act as a connector route to the Jack Markell Trail.

# **Project Notes**

Contract advertised. Project construction anticipated to begin in Spring 2024

#### **DelDOT Project Portal Website**

School Lane Pathway Project Website - DelDOT

\_\_\_\_\_

## Contract No. T202201601; Senator Bikeway, Phase 3; Mifflin Rod. to Dover High School



## **Project Description**

This project will include the design and construction of a bike/ped pathway along RT8 from Mifflin Road to Dover High School. The pathway will be an extension of the Senator Bikeway and make the connection to Dover High School. The pathway is proposed to be 8' wide. This will improve safety and mobility for bike and peds along corridor.

## **Project Notes**

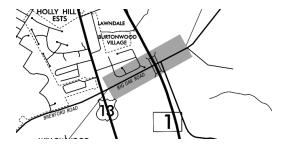
Contract awarded. Project construction anticipated to begin in Spring 2024.

## **DelDOT Project Portal Website**

Senator Bikeway Phase III, Mifflin Road to DHS Project Website - DelDOT

\_\_\_\_\_\_

## Contract No. T202201602; Big Oak Road Pathway



# **Project Description**

This project will involve the design and construction of a shared use pathway along Brenford Road (south of Smyrna) between US13 and the railroads tracks.

#### **Project Notes**

Addressing comments from semi-final plan review.

## **Project Schedule (Subject to change)**

- Final Right-of-Way Plan Submittal is scheduled March 2024
- Final Construction Submittal is scheduled March 2024
- PS&E Submittal is scheduled May 2024

## **DelDOT Project Portal Website**

Brenford Road Pathway Project Website - DelDOT

\_\_\_\_\_

## Contract No. T202201701; Cedar Neck Road Pathway

## **Project Description**

Project will include design and construction of a pathway along Cedar Neck Road from the canal to Hickman Road. The proposed pathway will improve safety and mobility for bicycles and pedestrians.

#### **Project Notes**

Addressing comments from semi-final plan review.

## **Project Schedule (Subject to change)**

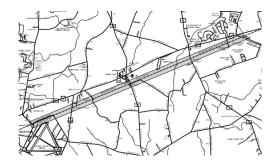
• Final Construction Plan is scheduled February 2024

## **DelDOT Project Portal Website**

Cedar Neck Road Pathway Project Website - DelDOT

\_\_\_\_\_

Contract No. T20223001; Georgetown to Lewes Trail – Fisher Road to Airport Road



## **Project Description**

This is the final phase of the Georgetown to Lewes Trail. The project will include the construction of a multi-use trail along and adjacent to the state-owned railroad as well as road intersection improvements where the rail line crosses a road.

#### **Project Notes**

Addressing comments from semi-final plans.

### **Project Schedule (Subject to change)**

Final Plan is scheduled for January 2024

### **DelDOT Project Portal Website**

Georgetown to Lewes Trail, Fisher Road to Airport Road Project Website - DelDOT

## Contract No. T202301601; West Street Pathway Extension, Dover

## **Project Description**

Design and Construction of a shared use pathway along West Street and New Burton Road to improve safety and mobility for bicyclist and pedestrians.

#### **Project Notes**

Final plans submitted in January 2024.

## **Project Schedule (Subject to change)**

• PSE is schedule June 2024.

## **DelDOT Project Portal Website**

West Street Pathway Project Website - DelDOT

\_\_\_\_\_\_

Contract No. T202301701; Munchy Branch Pathway, Phase II

### **Project Description**

The Munchy Branch Road Pathway involves the addition of an 8'-10' wide concrete bicycle/pedestrian trail from Field Lane to Wolfe Neck Road, on the south side of the road. Curb ramps and crosswalk striping will also be provided at intersecting side streets. The trail will improve safety and mobility for bicyclists and pedestrians.

### **Project Notes**

Addressing comments from semi-final plan review.

## **Project Schedule (Subject to change)**

- Final ROW Plan is scheduled for March 2024
- Final Construction Plan is scheduled March 2024
- PS&E Submittal is scheduled July 2024

## **DelDOT Project Portal Website**

N/A